

Ronny Lutz and the PEGASOS team
The 14th International GEMS workshop
6-8 September 2023, Jeju Island and virtual





# PEGASOS OVERVIEW Product Evaluation of GEMS L2 via Assessment with S5P and Other Sensors

## **PEGASOS** consortium



- DLR
  - German Aerospace Center
  - Remote Sensing Technology Institute



- AUTH
  - Aristotle University of Thessaloniki
  - Laboratory of Atmospheric Physics



- BIRA-IASB
  - Royal Belgian Institute for Space Aeronomy
- IUP-UB
  - University of Bremen
  - Institute for Environmental Physics





**ESA - ESRIN** 



## Main objectives



- Evaluation of GEMS L2 data products using
  - a) TROPOMI and other space-borne instruments
  - b) ground-based instruments

a)	b)
TROPOMI / S5P	Brewer
OMI / Aura	Dobson
GOME-2 / MetOp	Ozonesondes
IASI / MetOp	FTIR
VIIRS / S-NPP	MAX-DOAS
CALIOP / CALIPSO	PGN
AMI / GK-2A	NDACC

## Work packages



Ozone









Sulfur dioxide WP500



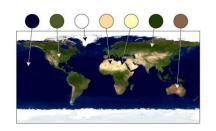
Aerosols WP800



WP100 (total)
WP200 (tropospheric)
WP300 (profile)



Formaldehyde WP600



Surface properties WP900

Work packages and GEMS L2 products to be evaluated



## HIGHLIGHTS

### WP100 – GEMS Total Ozone Column



#### **Evaluation Team:**

**K. Garane**, AUTH (Team Lead)

T. Verhoelst, BIRA-IASB

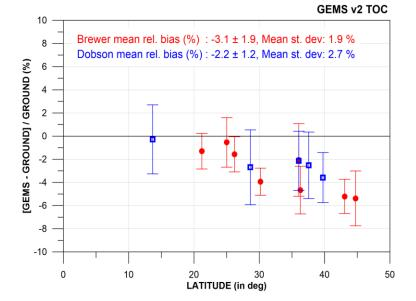
K.-P. Heue, DLR

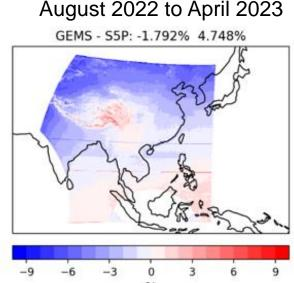
S. Compernolle, BIRA-IASB

#### Main results so far:

20 months of GEMS O3T v2.0 data showed:

- Mean relative bias w.r.t. gr-based stations and other satellite missions:
   -2 %
- North South gradient with an annual cycle:
  - Very good agreement during spring, summer and autumn months (0 to -1%).
  - During winter months and for higher latitudes GEMS underestimates total ozone by up to 4-6%.





**Left:** Mean relative bias (%) of the GEMS O3T observations w.r.t. ground-based reference measurements from Brewer and Dobson stations within the GEMS FOV.

**Right:** The mean percentage difference between the O3T observations from GEMS and S5P over the GEMS FOV.

## WP200 - GEMS Tropopspheric Ozone

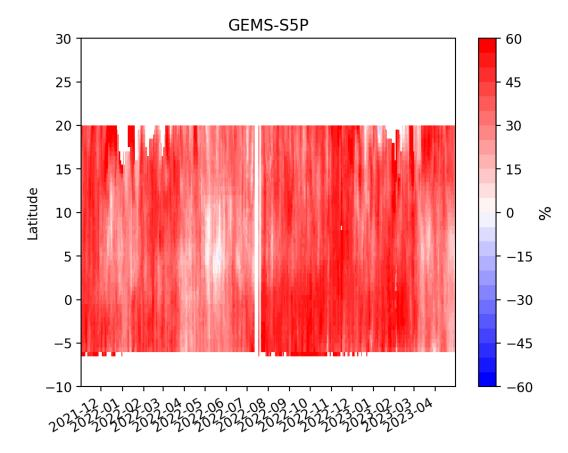


#### **Evaluation Team:**

Klaus-Peter Heue, DLR / TUM Daan Hubert, BIRA-IASB

#### Main results so far:

- Positive bias (~40%) in the tropics relative to S5P and GOME-2
- Positive bias (~20 DU) relative to sondes in Kuala Lumpur and Hong Kong
- Good agreement to sondes in Pohang and Pengyiachu



Mean deviation of tropospheric ozone relative to S5P for the period Dec 2021 -April 2023. The S5P CCD data is not available outside the tropical band.

## WP300 – GEMS Ozone Profile (O3P)

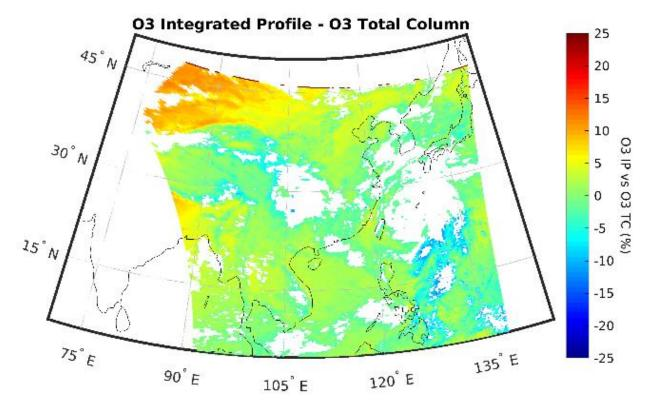


#### **Evaluation Team:**

Keppens, Arno (BIRA-IASB)
Hubert, Daan (BIRA-IASB)
Lambert, Jean-Christopher (BIRA-IASB)

#### Main results so far:

- Order of 10 % negative bias and 10-20 % dispersion in strato
- Strong positive UTLS / tropo bias
- ~5 % integrated negative bias
- Clear effect of optical path
- Mostly off-diagonal sensitivity
- DFS ~1.5 from lower stratosphere
- 5-10 km effective vertical resolution (FWHM)



#### See more details in:

"GEMS ozone profile validation (L2 v2) within the ESA PEGASOS project" Sept. 6, 3:40 PM

Diff. between O3P and O3T is positive for high SZA, seasonal for low SZA, overall ±1 % with 2 % dispersion (1:45 UTC FC scan for June 1, 2022)

#### **WP400 – GEMS NO2**

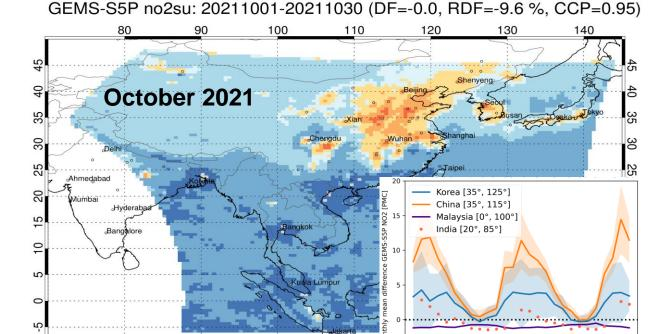


#### **Evaluation Team:**

Kai-Uwe Eichmann (IUP-UB), Gaia Pinardi, Steven Compernolle, Tijl Verhoelst (BIRA)

#### Main results so far:

- GEMS V2 total NO2: good agreement in cleaner areas towards the North
- GEMS low bias (~ -1 PMC) in the South.
- In polluted cases mainly in winter GEMS shows a high bias (> 10 PMC).
- Tropospheric/stratospheric NO2 currently not usable (->V2.1).
- Comparison with ground-based PGN measurements show a positive total NO2 bias at all 5 sites, ranging from almost zero (Kobe) to over 10 PMC (90%) at Beijing.



Monthly mean of time collocated GEMS – TROPOMI total NO2 column differences [PMC]. Monthly mean differences for 4 regions [PMC] and standard deviation (China/Korea).

15.00

100

0.00

-1.00

[PMC]

\*PMC: Pmolec/cm<sup>2</sup>

## WP500 - GEMS Sulphur dioxide columns

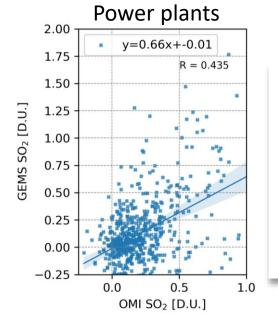


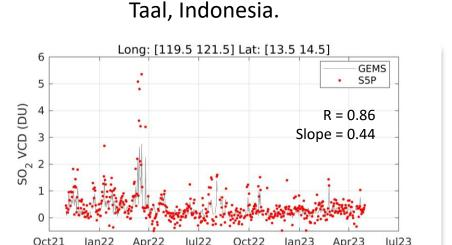
#### **Evaluation Team:**

M. E. Koukouli | AUTH (Team Lead)N. Theys | BIRA

#### Main results so far:

- Performed daily, monthly & seasonal comparisons of GEMS v2.0 with OMI/Aura, OMPS/NPP & S5P/TROPOMI SO<sub>2</sub>
- For regions with low viewing angles (mostly volcanoes), similar patterns are observed. GEMS v2.0 VCDs agree with other sensors within 50% (even better for SCDs).
- For large viewing angles (India and North China), comparison is less conclusive as several artefacts are present in the GEMS data.





Scatter plot (left) of the L3 spatiotemporal collocated GEMS v2.0 and OMI/Aura SO<sub>2</sub> VCD over Power Plant locations in the GEMS FOV.

Timeseries [right] over the continuously outgassing Taal volcano in Indonesia for GEMS v2.0 and S5P.

#### WP600 - GEMS HCHO

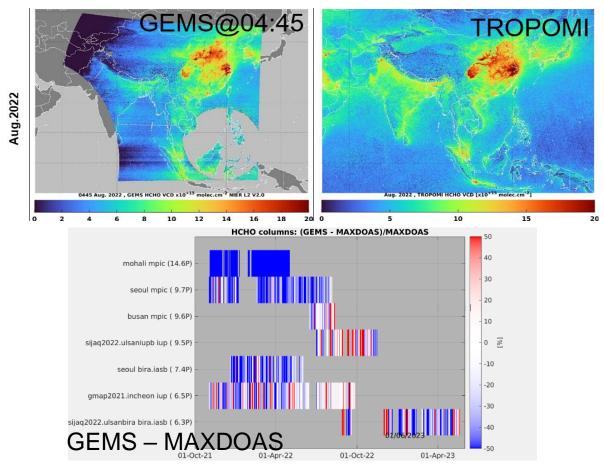


#### **Evaluation Team:**

Isabelle de Smedt, Gaia Pinardi, Corinne Vigouroux, Steven Compernolle (BIRA), Kai-Uwe Eichmann (IUP-UB)

#### Main results so far:

- Good agreement with TROPOMI over Eastern China and Korea, but strong underestimation over India.
- MAX-DOAS and FTIR comparisons give results equivalent to TROPOMI, with the exception of Mohali in India.
- However, it has been shown that the GEMS HCHO column is dominated by the model correction over Eastern China and Korea.



(Top) GEMS@04:45 - TROPOMI monthly mean HCHO columns from August 2022. (Bottom) GEMS – MAXDOAS relative differences for 7 Asian stations.

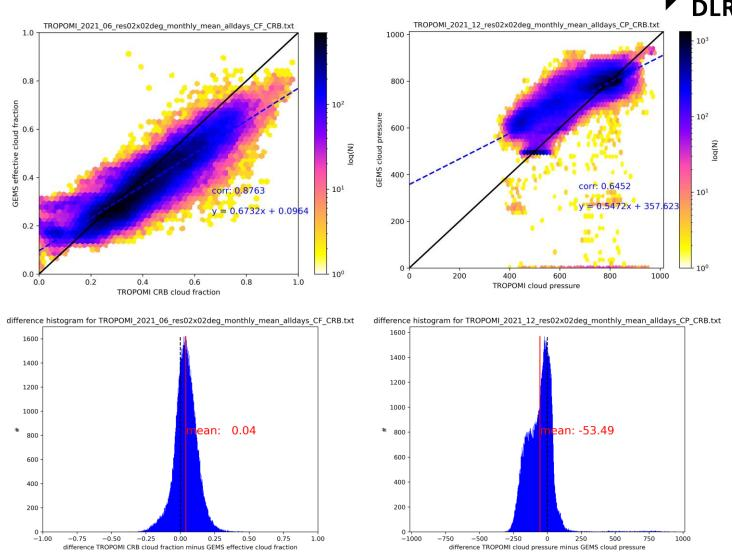
### WP700 - GEMS Clouds

#### **Evaluation Team:**

Ronny Lutz, DLR

#### Main results so far:

- Very good agreement for cloud fraction:
  - correlation 0.87
  - mean difference 0.04
- Good agreement for cloud pressure:
  - correlation 0.65
  - mean difference -50 hPa
- Deviations appear over bright surfaces and extreme viewing zenith angles
  - to be addressed in v3 of the CLD data



Comparison with TROPOMI/S5P cloud fraction (left) and cloud pressure (right) for June and December 2021.

## WP800 – GEMS Aerosols (UVAI)



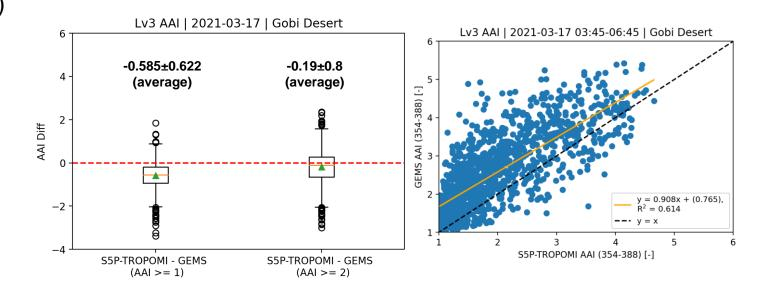
#### **Evaluation Team:**

M. E. Koukouli | AUTH (Team Lead)

- P. Fountoukidis | AUTH
- **D. Balis** | AUTH

#### Main results so far:

- Overall, the GEMS AAI overestimates the levels reported by S5P & GOME2/Metop.
- Comparisons were found to have strong dependency on the specific event and/or the sensors pixel size.
- For strong dust events, a satisfactory agreement between S5P and GEMS is reported.



Box plot (left) and scatter plot (right) of the L3 spatiotemporal collocated AAI between S5P and GEMS, for the case study on 17 March 2021. Filtering for the high dust events, for AAI > 2, brings the two sensors is great agreement.

## WP800 - GEMS Aerosols (ALH)



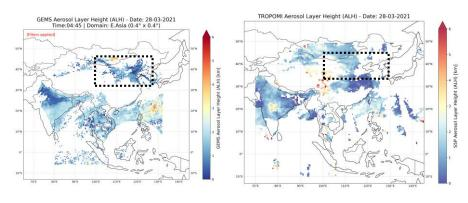
#### **Evaluation Team:**

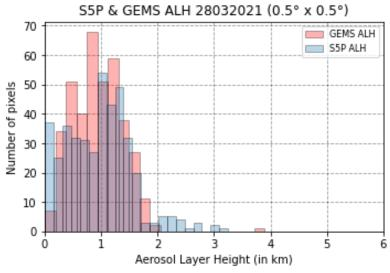
M. E. Koukouli | AUTH (Team Lead)

- K. Michailidis | AUTH
- D. Balis | AUTH

#### Main results so far:

- GEMS ALH v2.0 is reported well within range with the S5P ALH & CALIOP/Calipso backscatter signal for the identified dust events.
- Figure comparisons will focus on the CALIOP/Calipso spatio-temporal collocations, cleanly separating dust and smoke events.





Upper: GEMS [left] & S5P [right] ALH on 28/03/2021. Lower: Histogram comparison of heights within the black box at the top plots.

## **WP900 – GEMS Surface Product**

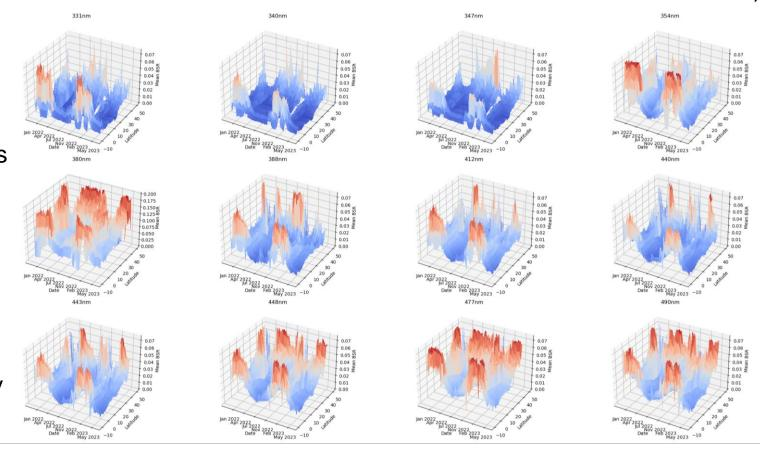


#### **Evaluation Team:**

Pascal Hedelt, DLR

#### Main results so far:

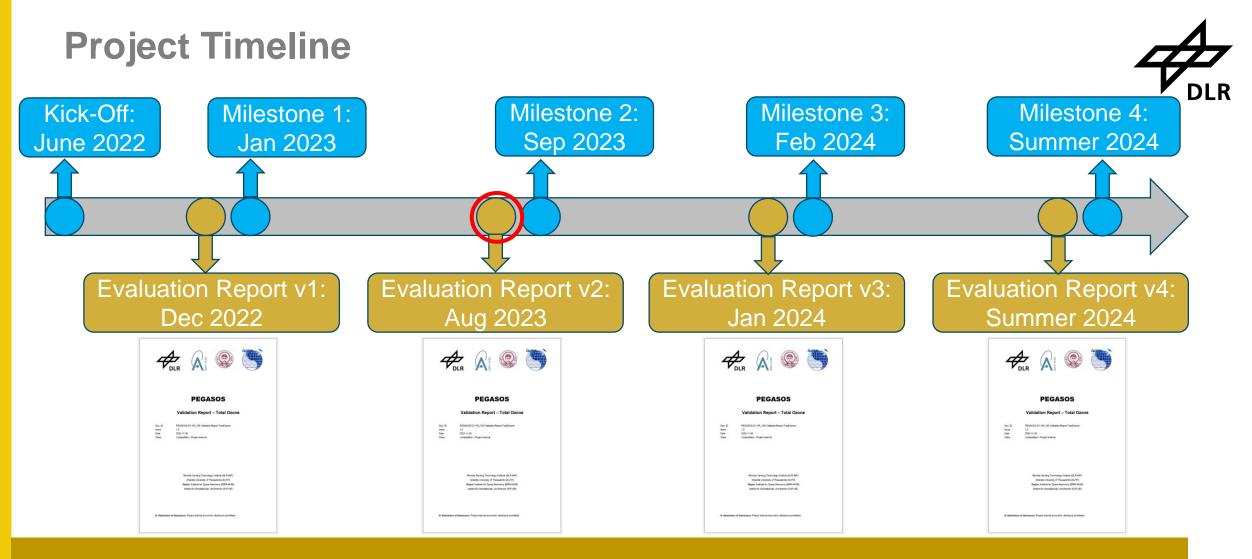
- Definition of quality flag needs to be reconsidered, mostly bad quality over land pixels
- Strong difference between daily BSR and S5P/GOME2 DLER database
- 380nm BSR shows significantly high bias
- Strong latitudinal dependency of BSR as a function of season is visible in all wavelengths
  - → Straylight issues might be the cause



Zonal mean BSR as a function of time for each wavelength: A strong latitudinal dependency as a function of season is visible. 380nm BSR shows exceptionally high values in comparison to other wavelengths.



## PROJECT STATUS



- Intermediate Evaluation reports (v1-v3) are not public and only shared with the GEMS team.
- Feedback from the GEMS colleagues on the reports is well appreciated
- Final Evaluation reports (v4) will be published on the ESA website.



## OUTLOOK

### **GEMS L2 data versions**



- PEGASOS Evaluation Report v1:
  - GEMS L2 data version 1
- PEGASOS Evaluation Report v2:
  - Mix of GEMS L2 data version 1 and 2
  - V2 reprocessing is finished now
- PEGASOS Evaluation Report v3:
  - GEMS L2 data version 2
- PEGASOS Evaluation Report v4:
  - GEMS L2 data version 3 (if available)

## Thank you for your attention



#### And a special THANK YOU for the very good collaboration with our GEMS colleagues!



Picture taken at the 2nd PEGASOS project meeting in June 2023, Greece