Estimating ensemble likelihoods for the Sentinel-1 based Global Flood Monitoring product of the Copernicus Emergency Management Service

C. Krullikowski¹, C. Chow¹, M. Wieland¹, S. Martinis¹, B. Bauer-Marschallinger², F. Roth², P. Matgen³, M. Chini³, R. Hostache³, Y. Li³, P. Salamon⁴ ¹German Aerospace Center (DLR)

²TU Wien

³ Luxembourg Institute of Science and Technology

⁴ Joint Research Centre, European Commission

EGU General Assembly, April 24 – 28 2023, Vienna

EGU General 2023


NH 6.3. SAR remote sensing for natural and human-induced hazard applications








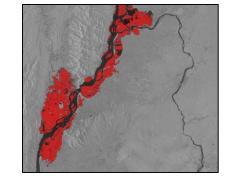









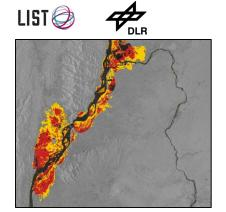
LIST 🥏



Pot. water Pot. land




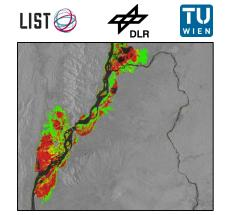




Pot. water Pot. land









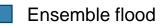
Pot. water Pot. land






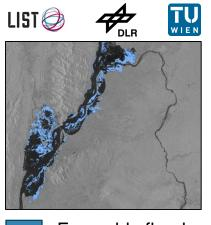






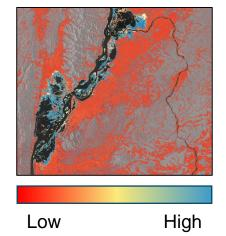







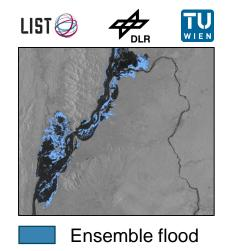
Ensemble flood

Flood likelihood

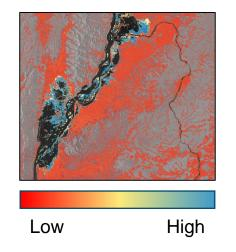




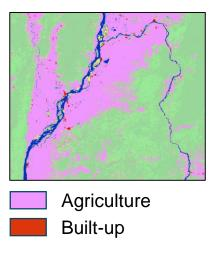




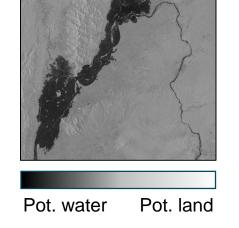
Flood likelihood

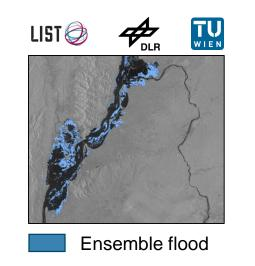


Land cover

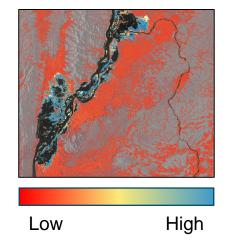




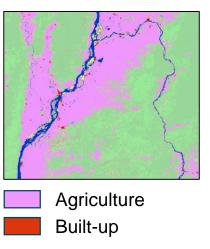


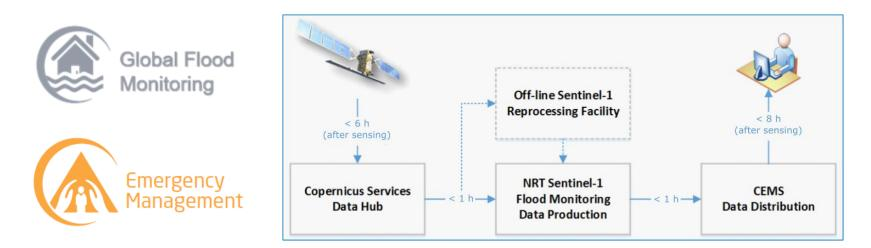


Flood likelihood



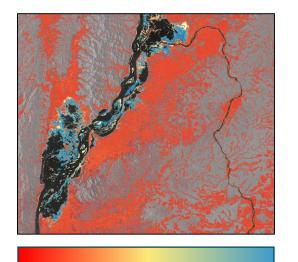
Land cover





Generation of ensemble likelihoods





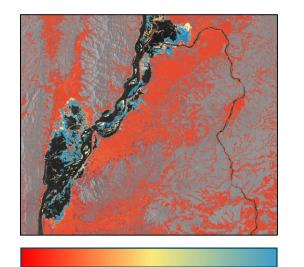
Low

High

Non-flood regime		Flood regime		
0	50	100		
high non-flood	low non-flood	5		
confidence	flood confide	nce confidence		

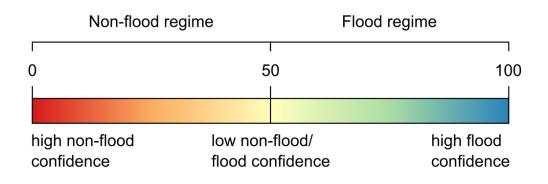
Generation of ensemble likelihoods

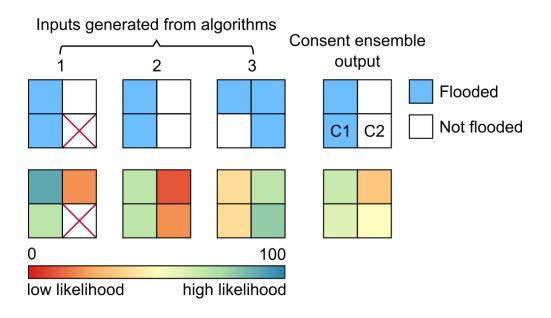




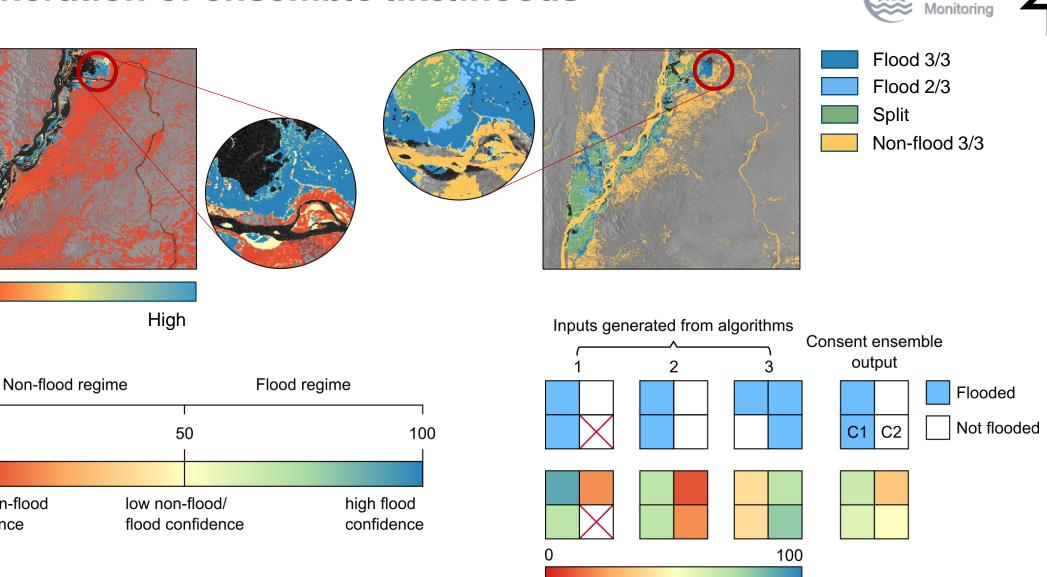
_OW			

High





Generation of ensemble likelihoods



low likelihood

high likelihood

Global Flood



Low

0

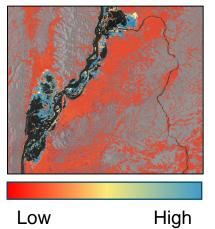
high non-flood

confidence

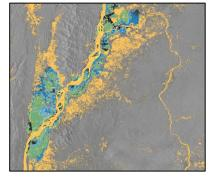
Results

Global Flood Monitoring

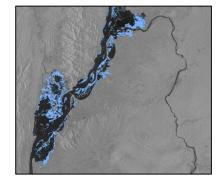
Flood likelihood

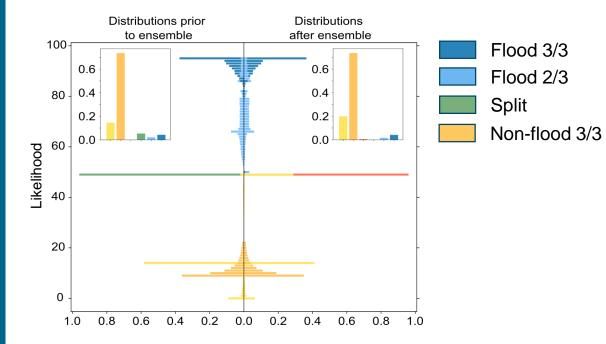


Flood classifications



Flood ensemble





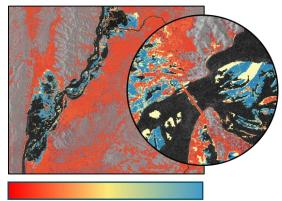
13







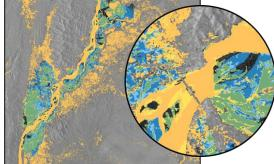
Flood likelihood



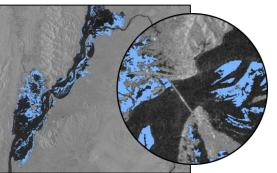
High

Low

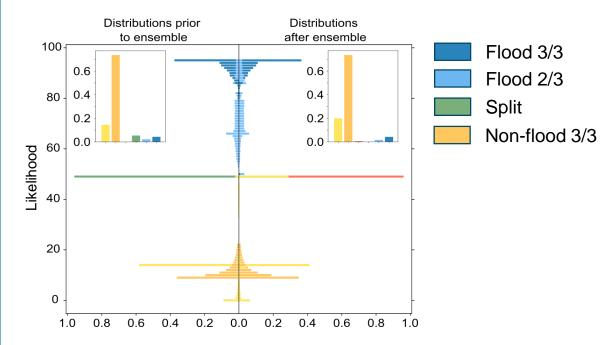
Flood classifications

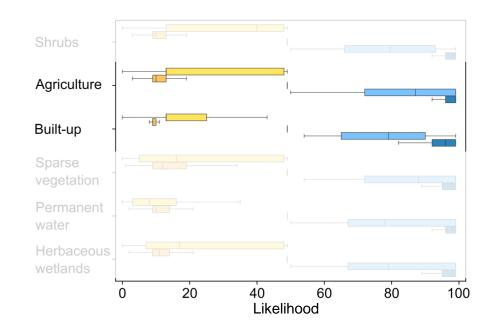


Flood ensemble



Agriculture
Built-up





14

Résumé



- Flood likelihood values guide end-users
- Caution for pixels with low likelihood values
- Low likelihood values can express low statistical robustness
- Agriculture challenges SAR-based flood detection

Thank you for your attention

Questions?

Contact me via christian.krullikowski@dlr.de.

Read the preprint on https://arxiv.org/abs/2304.12488.

GFM Wiki https://extwiki.eodc.eu/en/GFM Global Flood Awareness System https://www.globalfloods.eu/glofas-forecasting/







