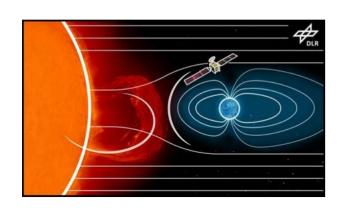
# Space Weather Research and Operations at the German Aerospace Center (DLR) Institute for Solar-Terrestrial Physics

### J. Berdermann







**German Aerospace Center - Site Neustrelitz** 





LAMPOLDSHAUSEN

STUTTGART


Over **100 years research on** the interaction of electromagnetic waves with the **atmosphere/ionosphere**.

**20 years** of **space weather research** with a focus on the ionosphere (preoperative ionospheric service since 2004).

On 27.06.2019 the **new DLR Institute for Solar-Terrestrial Physics** is put into operation by decision of the DLR Senate.



Site of the **Heinrich-Hertz-Institute for Solar- Terrestrial Physics** Berlin-Adlershof (Academy of Sciences GDR)





### **Institute Vision**

To establish and apply the scientific and technological capability to:

- Provide timely, accurate and reliable space environment observations
- Develop user relevant space weather products and forecasts
- Foster the resilience of critical technological infrastructures of our society by dedicated vulnerability assessments and space weather impact studies

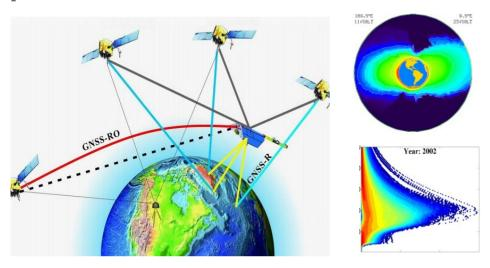
Space Environment Observations

User Products and Forecasts

Safeguard Critical Infrastructures



### **Space Based Observations**



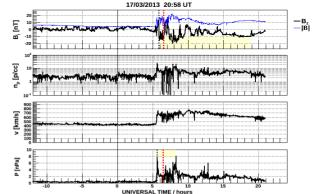
- GNSS measurements on board LEOs will play a key role in ionospheric monitoring
- long-term experience in data retrieval and scientific use of both techniques



DLR is a **member of the Real Time Solar Wind (RTSW) observation network** involved in the data transfer and the analysis of NASA's Advanced Composition Explorer (ACE) and the Deep Space Climate Observatory (DSCOVR)

satellite





→ Reliable Space Weather information and forecasts at the earliest opportunity

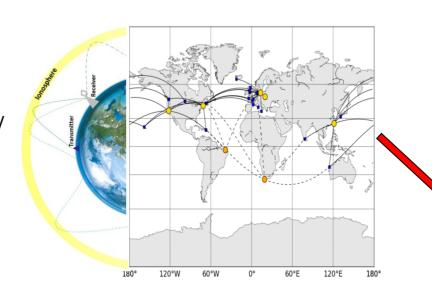


Ray path

### **Ground Based Observations**

### **GIFDS: Global Ionospheric Flare Detection System**

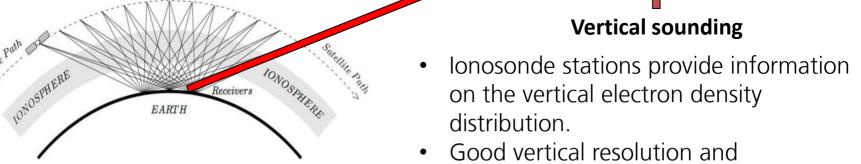
- Reception of very Low Frequency (VLF) signals
- Detection of particle precipitation at high latitudes is important for transpolar flights



**GNSS TEC measurements** are most important data source for

research and space weather service.

- Global coverage
- Multi-frequency, multi-GNSS
- Good horizontal resolution



Electron density

LoS

complementary to GNSS based sounding



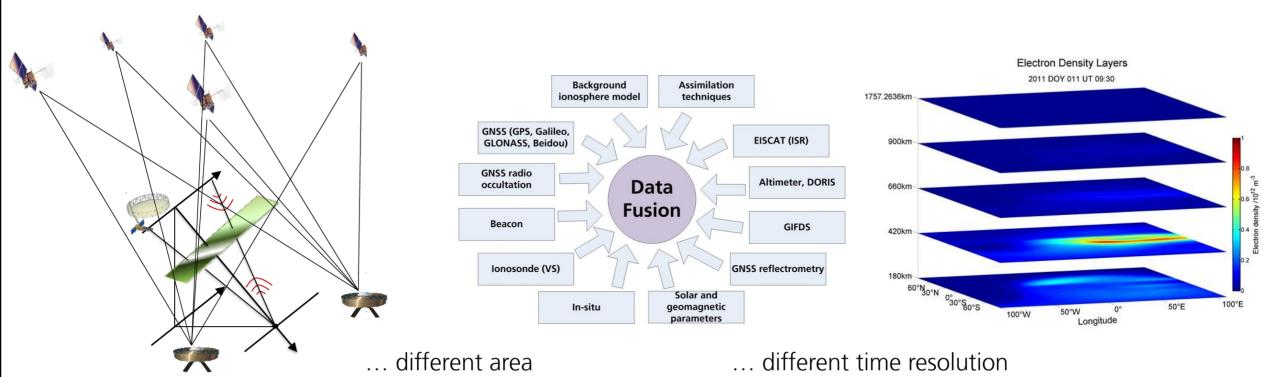
### **Data Fusion and Reconstruction**

One goal is to generate 3D electron density reconstructions of the geo-plasma environment with high temporal and spatial resolution by means of data fusion and reconstruction.

Data originating from different sources have to be harmonized

... different altitude

... different sounding geometry



... different latentcy

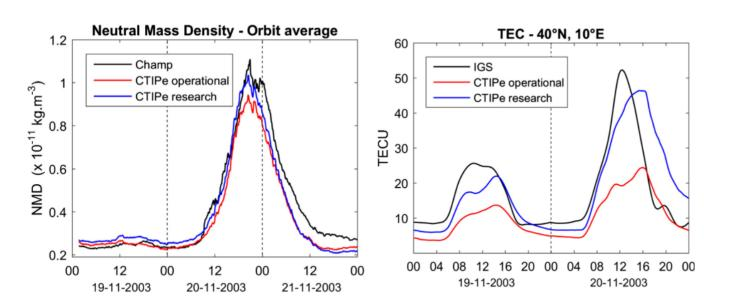
... different accuracy



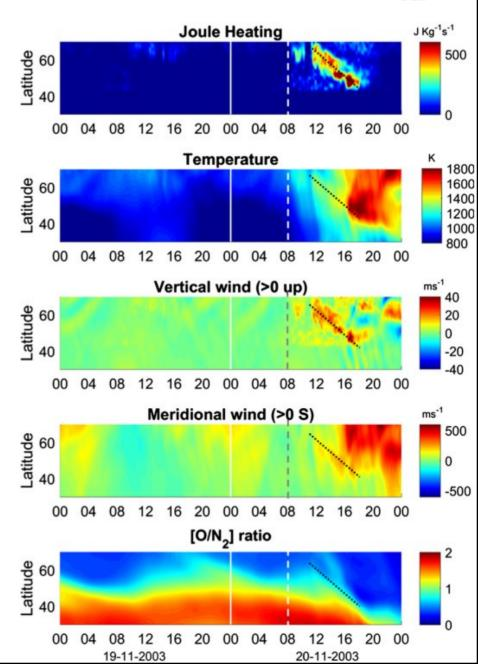
### **Physical Modelling**

# Storm dynamics at z=400km reproduced with CTIPe

### Validation of CTIPe results with neutral density from CHAMP and TEC from IGS

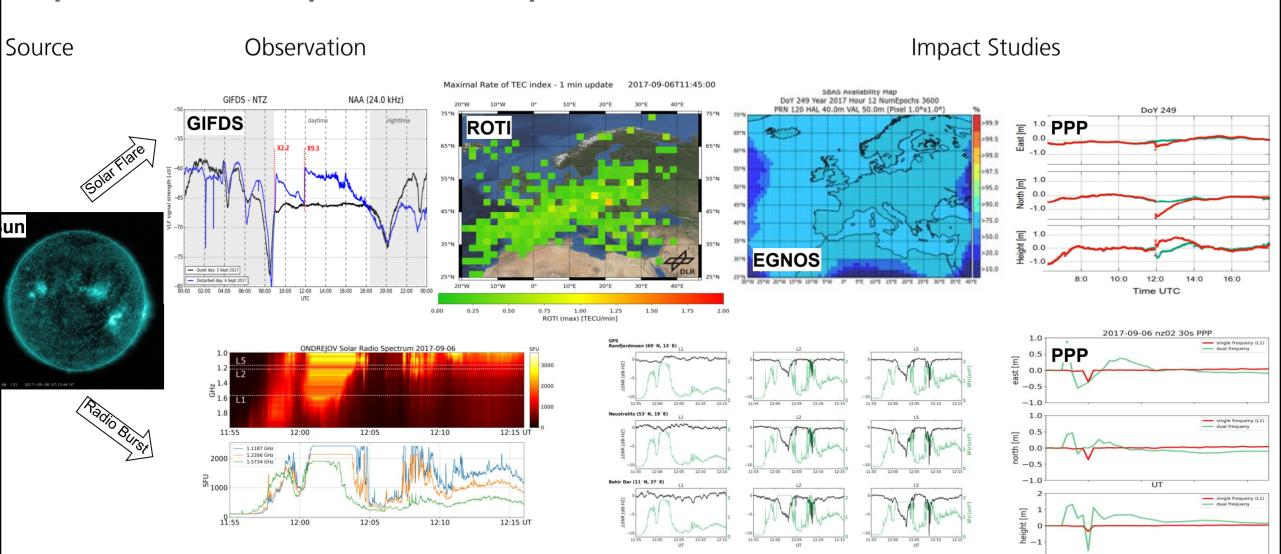


I. Fernandez-Gomez, M. Fedrizzi, M. V. Codrescu et al., On the difference between real-time and research simulations with CTIPe, Advances in Space Research, https://doi.org/10.1016/j.asr.2019.02.028



### **Space Weather Impact Studies (Space Weather Events on 06/09/2017)**



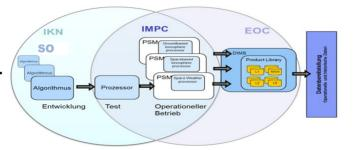


- Berdermann, J., Kriegel, M., Banys, D., Heymann, F., Hoque, M. M., Wilken, V., et al. (2018). lonospheric response to the X9.3 Flare on 6 September 2017 and its implication for navigation services over Europe. Space Weather, 16. <a href="https://doi.org/10.1029/2018SW001933">https://doi.org/10.1029/2018SW001933</a>
- Sato, H., Jakowski, N., Berdermann, J., Jiricka, K., Heßelbarth, A., Banyś, D., Wilken V. (2018), Solar Radio Burst Events on 6 September 2017 and Its Impact on GNSS Signal Frequencies. Space Weather, 16. https://doi.org/10.1029/2018SW001933

### **Pre-operational Services and Validation**



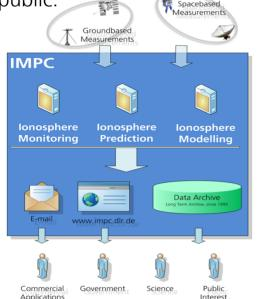
**Development** of prototypical services and applications at the **DLR Institute for Solar-Terrestrial Physics** 



**Provision** of web services and data products by the **DLR Earth Observation Center** 

#### **IMPC**

Near real-time ionosphere monitoring and prediction of ionospheric conditions to support decision makers and the public.



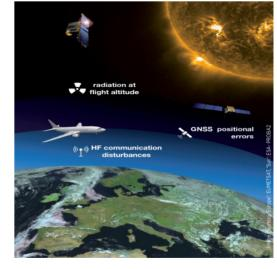
### **ESA SSA SWE I-ESC**

DLR is responsible for the coordination and service provision of the ESA Expert Service Center Ionospheric Weather.



#### **PECASUS**

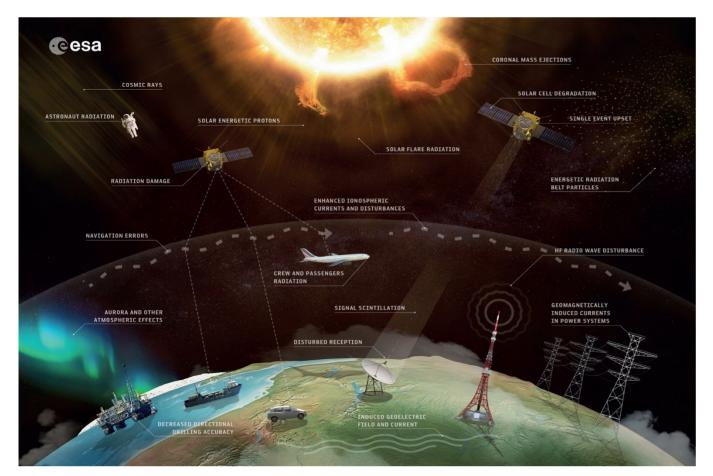
A Global ICAO Space Weather Centers is operated by the PECASUS consortium since Nov. 07.11.2019. DLR's role is to provide data to support GNSS user services.






### **Characterization and Prediction of Ionospheric Disturbances**

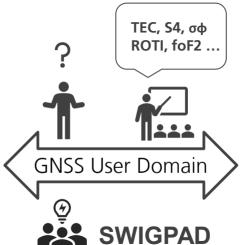
Space Weather Impact on GNSS Performance – ESA Project SWIGPAD

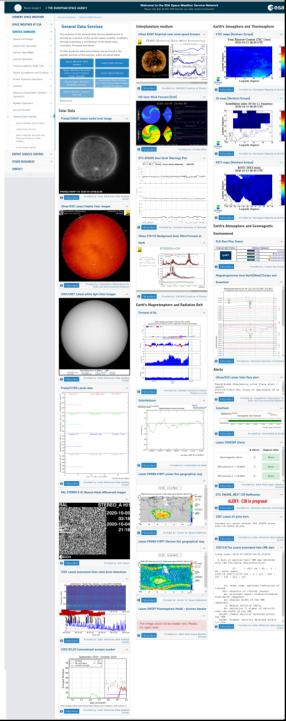


Understanding Space Weather



and its effects on our technology



























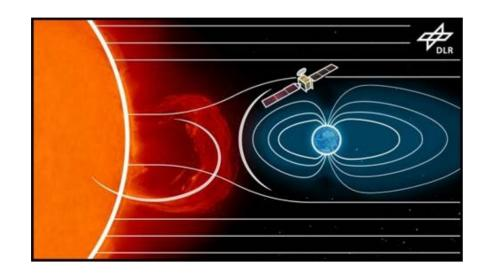








# Thank you!



### **Contact:**

Jens Berdermann Institute for Solar-Terrestrial Physics Department Space Weather Impact

<u>Jens.Berdermann@dlr.de</u> +49 3981 480 106