How valuable are citizen science data for a space-borne crop growth monitoring? – The reliability of self-appraisals

Motivation

Aim:

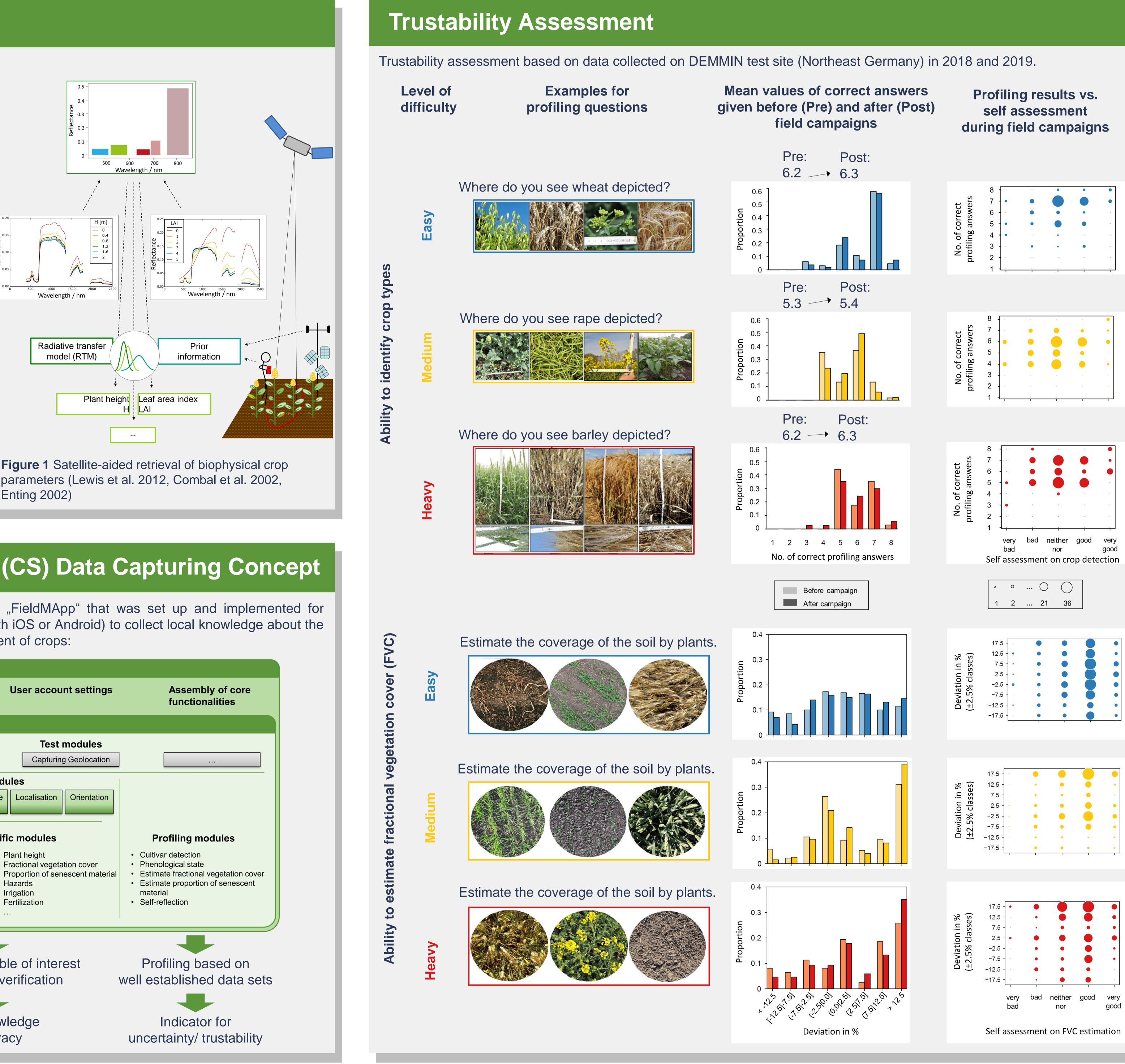
Physically based satellite-aided retrieval of biophysical state variables with Earth Observation Land Data Assimilation System (EO-LDAS)

Problem:

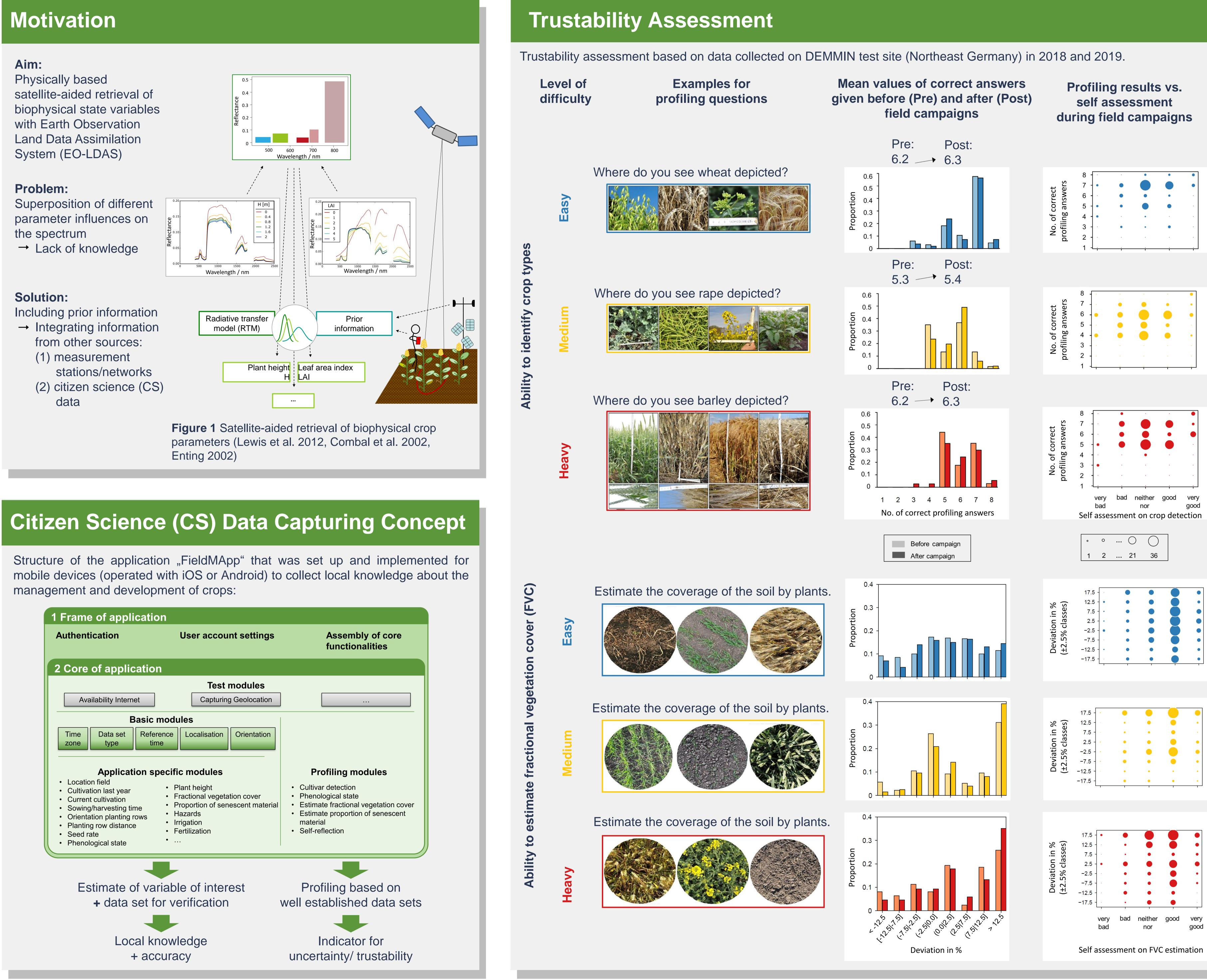
Superposition of different parameter influences on the spectrum

Including prior information

- data



management and development of crops:



Contact

- 1 Friedrich-Schiller-Universität Jena Institute of Geographie Earth Observation Grietgasse 6 | 07743 Jena (Germany) sina.truckenbrodt@uni-jena.de
- 3 German Aerospace Center (DLR) Neustrelitz German Remote Sensing Data Center National Ground Segment Neustrelitz (Germany)
- 2 German Aerospace Center (DLR) Jena 4 University of Applied Sciences Neubrandenburg Institute of Data Science Citizen Science Jena (Germany)
 - Geodesy and Geoinformatics
 - Neubrandenburg (Germany)

S.C. Truckenbrodt ^{1, 2}, F. Klan², E. Borg ^{3, 4}, K.-D. Missling ³, C.C. Schmullius ¹

References

Combal, B., F. Baret, M. Weiss, A. Trubuil, D. Macé, A. Pragnère, R. Myneni, Y. Knyazikhin & L. Wang (2002): Retrieval of canopy biophysical variables from bidirectional reflectance. Using prior information to solve the ill-posed inverse problem.— Remote Sesning of Environment 84, 1-15.

Enting, I.G. (2002): Inverse problems in atmospheric transport. Cambridge: University Press.

Lewis, P., J. Gómez-Dans, T. Kaminski, J. Settle, T. Quaife, N. Gobron, J. Styles & M. Berger (2012): An Earth Observation Land Data Assimilation System (EO-LDAS).— remote Sensing of Environment 120, 219-235.

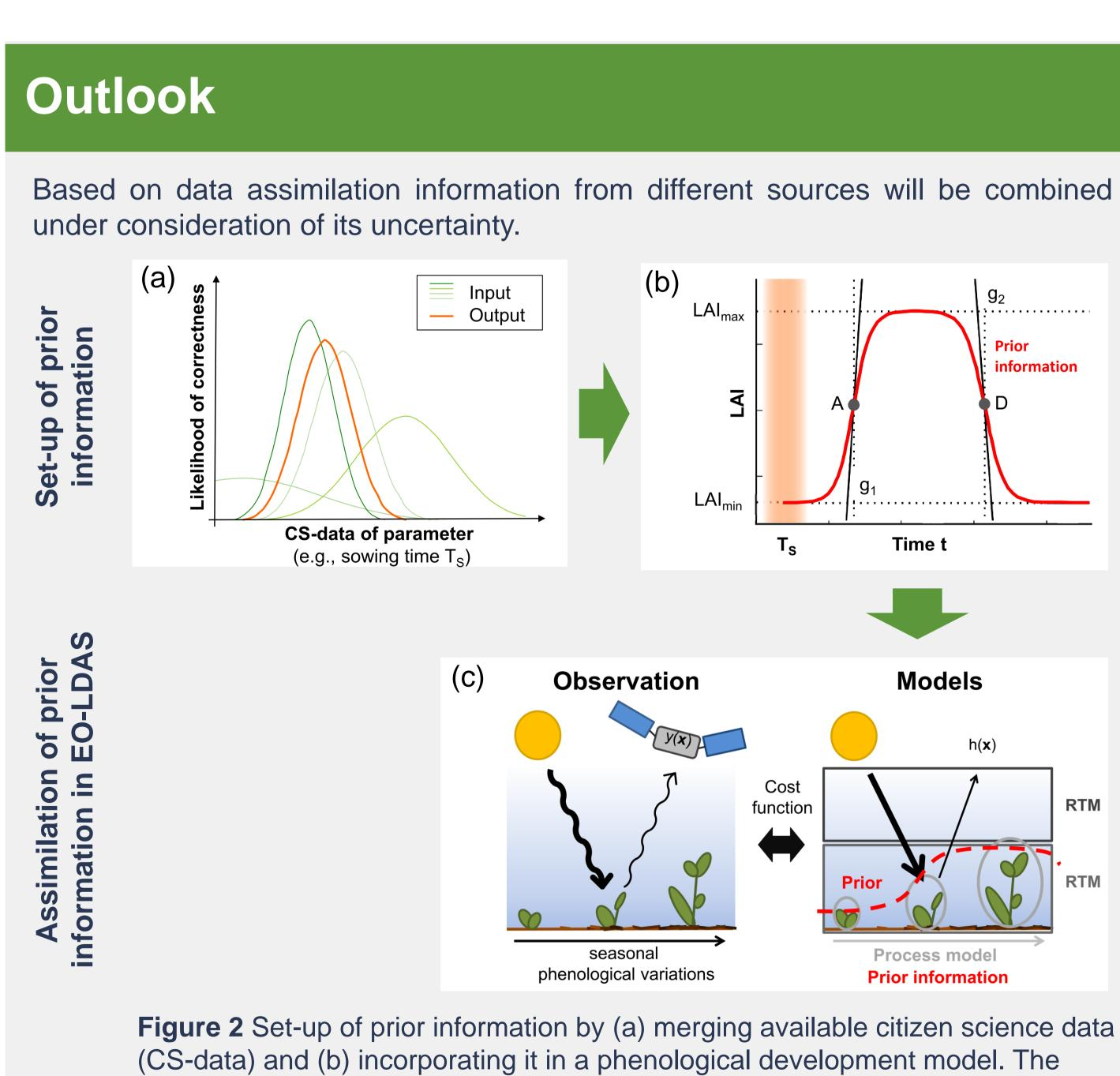
Summary

Aim of the project is to quantify the impact on the quality of the biophysical parameter retrieval when citizen science data are assimilated into the prior information that is fed in the physically-based satellite-aided retrieval model Earth Observation Land Data Assimilation Scheme (EO-LDAS).

Preliminary results on the trustworthiness of the collected citizen science data regarding the classification of crop types indicate that:

- Approximately 75 % of crop types were identified correctly by 77 citizens/students.
- No significant increase in the accuracy of answers could be registered 2 to 5 days after first profiling of the citizens/students.
- Self-assessment seems to be no suitable indicator to transfer uncertainties determined by profiling from investigated parameters to parameters that are not directly investigable by profiling or measurement.

The integration of citizen science data (CS-data) in EO-LDAS presumes an investigation of the uncertainties of all other data sources regarding there spatial and temporal dynamic.



Acknowledgements

The project ,Biophys DEMMIN' is funded by the DLR (grant: 2467059). The authors cordially thank the people of DLR Neustrelitz, FSU Jena, GeoForschungsZentrum Potsdam, Julius-Maximilians-Universität Würzburg, Martin-Luther-Universität Halle-Wittenberg and University of Applied Science Neubrandenburg, that voluntary contributed to the underlying set of citizen science data. We gratefully acknowledge the Darberkower Landhof Kruckow for the support with data and the possibility to do investigations on the agricultural fields. We express our gratiude to Maximilian Enderling, Jan Füsting, Maya Köhn, Max Moebius and Henning Woydt for implementing the application "FieldMApp".



EGU2020-13332

resulting prior information is (c) assimilated in the Earth Observation Land Data Assimilation Scheme (EO-LDAS; scheme after Lewis et al. 2012).

